Heritage Value

- The most significant political, social, and architectural landmark in British Columbia.
- Interior and exterior finishes exemplify the design virtues of such local materials as maple and cedar, and Nelson Island granite, Haddington Island andesite, and Jarvis Inlet slate.

Character Defining Elements


- Prominent position
- Contiguous spatial relationship to the Empress
- Situation of the building within the context of a manicured English lawn
- Commemorative fountains and statues on the Legislative grounds, including the Queen Victoria statue, War Memorial and statue of Captain Cook
- Exterior design features...etc...



Proposal:

Security upgrades to the main frontage of the Legislative Assembly of British Columbia.

*No heritage alteration permit or city approvals are required

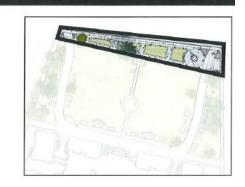




BIG MOVES

1 RECONCILES GEOMETRY OF LEGISLATURE BUILDING AND BELLEVILLE STREET

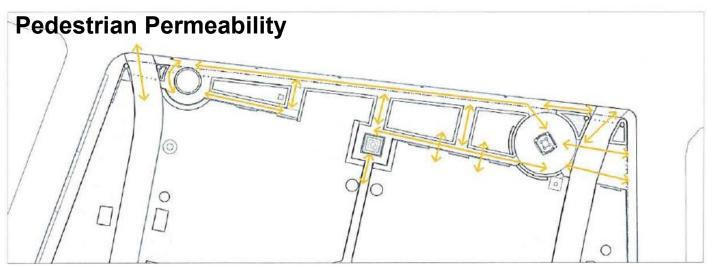




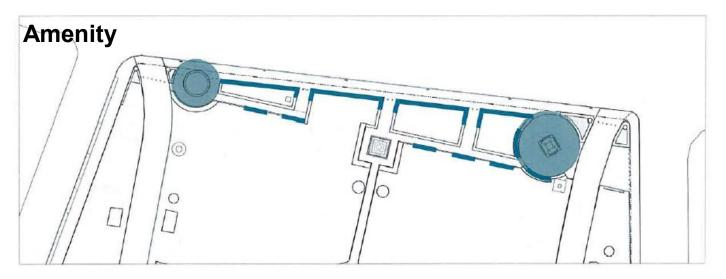






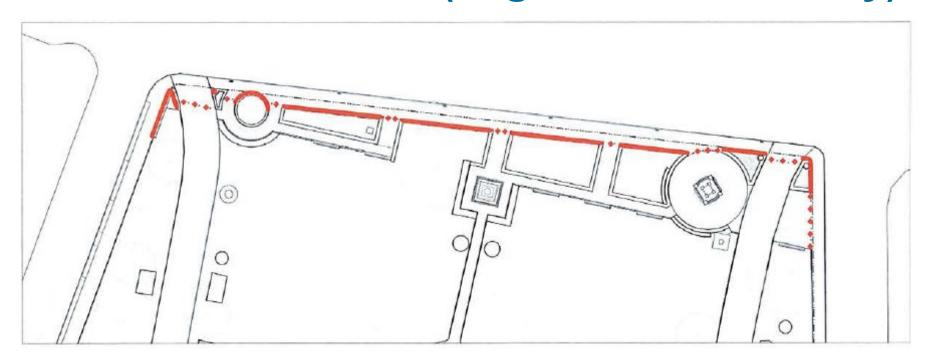


- Directed through grading and elements
- Walkways scaled for events and daily use



- Larger
 Cenotaph Plaza
- Sequence of spaces
- Seating Edges, benches
- Raised lawn and planted areas





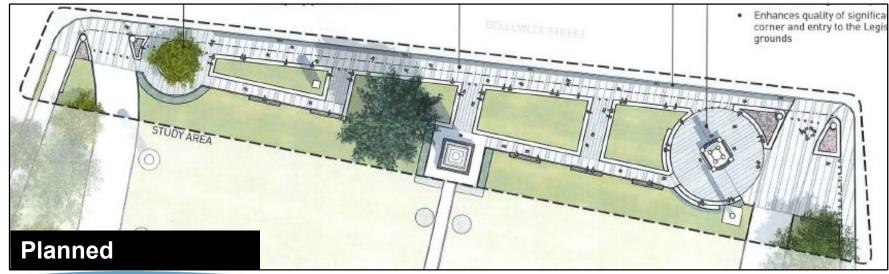
- Raised edges
- Removable bollards at driveways





VICTORIA

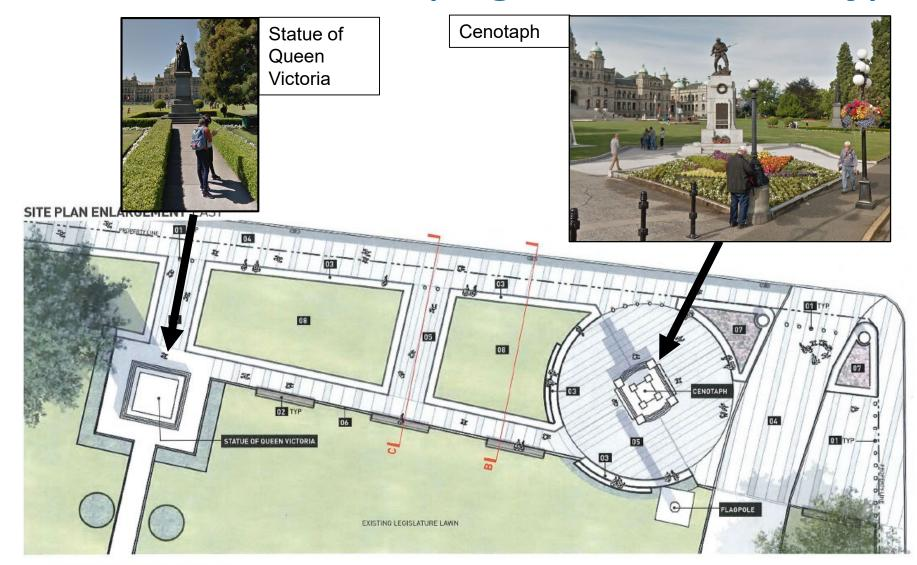
















STRENGTH



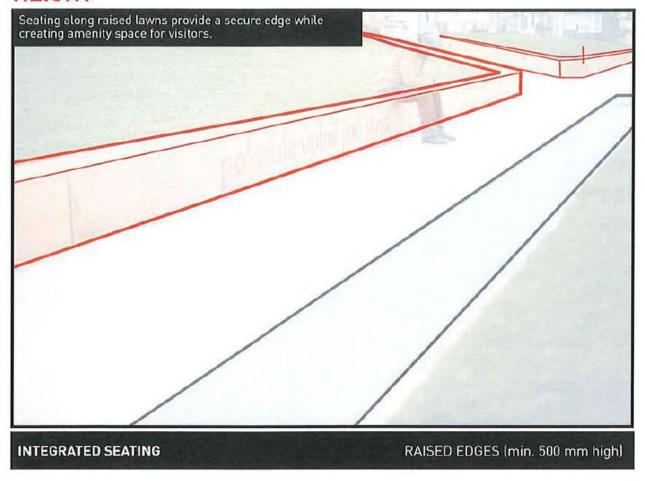


ATTACK VEHICLE SIZE AND SPEED

(15,000 lbs at 50 km/h)



HEIGHT













VIEW FACING SOUTH EAST FROM BELLEVILLE STREET SIDEWALK. THE STONE SEAT WALLS AND RAISED LAWN ANIMATE BELLEVILLE STREET AND PROVIDE INTEGRATED PROTECTION FROM VEHICLE ATTACKS





VIEW FACING SOUTH EAST FROM THE CORNER OF BELLEVILLE AND MENZIES STREETS. A NEW DOGWOOD TREE PROVIDES A SYMBOLIC MEETING PLACE AT THE NORTH-WEST CORNER OF THE SITE





BIRD'S EYE VIEW FROM THE CORNER OF BELLEVILLE AND GOVERNMENT STREET ILLUSTRATING THE DESIGNS INTEGRATION WITH THE INNER HARBOUR AND FORMAL GEOMETRIES OF THE LEGISLATUR











URD'S FYF VIEW FROM THE INNER HARBOUR AT NIGHT.



